Archaeology in Europeana's Publishing Framework



Overview

- Introduction to Europeana's publishing framework
- Content quality tiers and what these mean for your content
- Metadata quality tiers and how these affect search and browse in Europeana
- Practical suggestions on how to improve the quality of your metadata records
- Examples of archaeology content in Europeana


Europeana Collections



Collections * Explore * Exhibitions * Blog *

OUR SITES

LANGUAGE -





Content strategy

Europeana's platform is as good as the content it provides access to.

The content strategy focuses on:

- Quality instead of quantity
- Getting the right content to the right users at the right time
 - Creating rewarding user experiences



https://pro.europeana.eu/post/europeana-content-strategy

Europeana Publishing Framework

Four tiers of participation allow data partners to use Europeana as...

- 1. A search engine
- 2. A showcase
- 3. A platform for non-commercial re-use
- 4. A platform for free re-use

http://pro.europeana.eu/publication/publishing-framework




<u>Step Pyramid at Saqqara, Egypt</u>, Carole Reeves, Welcome Collection, CC-BY

Tier 1 - Search engine

WHAT YOU GIVE WHAT YOU GET

What you give:

- Content licenced with any Europeana rights statement
- A preview >0.1 megapixel (for image & video collections)
- A metadata record

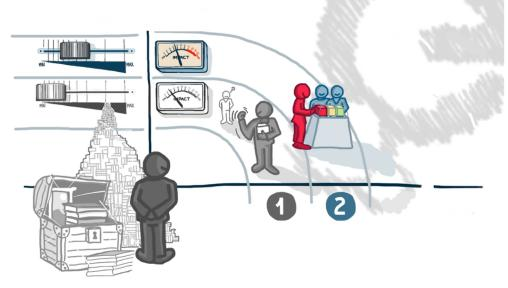


Tier 2 - A showcase

WHAT YOU GIVE WHAT YOU GET

What you give:

- Content labelled with any Europeana Rights statement
- A direct link to image and text objects (> 800 pixels for images)
- A link to an embeddable viewer for audio, moving image and 3D objects or a link to a web-page
- Metadata which supports discovery




Tier 2 - what you get

The potential for your content to be included in thematic collections



Collections Explore Exhibitions Blog





https://www.europeana.eu/portal/en/collections/archaeology

Tier 3 - showcase for non-commercial reuse

What you give:

- Content labelled with any licence that allows for reuse (e.g. CC BY-NC)
- A direct link to image and text objects (> 1,200 pixels for images)
- A link to an embeddable viewer for audio, moving image and 3D objects or a link to a web-page
- Metadata that supports discovery




Tier 3 - what you get

Your dataset showcased in Europeana Labs for potential re-use in non-commercial applications

1 minutes to read

VIEW DATA



Photographs and drawings of runestones in Sweden

Collections Academic Research ancienthistory archaeology sweden runestone Ancient History Medieval History Northern Europe Sweden Ancient World Medieval

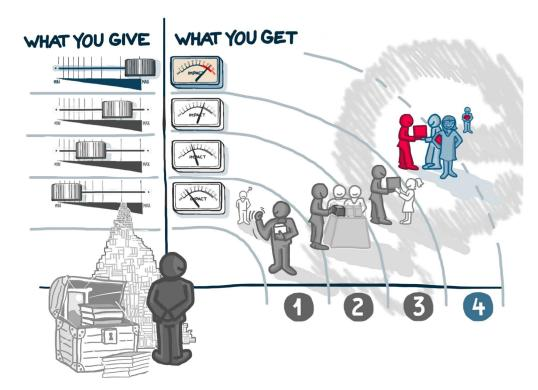
This dataset, provided by the Riksantikvarieämbetet, contains over

4500 drawings and old and modern photographs of runestones in Sweden.

Tier 4 - Free reuse


What you give:

- Openly licensed content (e.g. Public Domain) CC 0, CC BY)
- A direct link to image and text objects (> 1,200 pixels for images)
- A link to an embeddable viewer for audio, moving image and 3D objects or a link to a web-page
- Metadata that supports discovery



Tier 4 - what you enable

Your content will be showcased in Europeana Collections and Europeana Labs, and its licencing under CC0 or CC-BY will enable a range of re-uses including in commercial applications.



Wonders is an educational game about the world's cultural heritage for children of five to ten. Kids are invited on a discovery tour of 13 exciting locations across the globe and asked to complete various challenges to learn about these sites.

Tier 3 and 4 content



) 1]11 🖤 15



Europeana's Publishing Framework

Metadata in

Three tiers of quality criteria for metadata

Philadelphia College of Pharmacy and Science: students looking through microscopes in a laboratory Ca. 1933, The Wellcome Library United Kingdom, CC BY

Metadata tiers

The richer and better structured the metadata that you give, the more likely your content is to be returned in search results.

Adding information about subjects, places, time-spans and people means that more people will see and use your content.



Metadata Tier 1

- Metadata records fulfil the minimum mandatory requirements of EDM:
 - edm:type, edm:rights, edm:provider AND edm:dataProvider
 - Description OR title
 - Subject, type, spatial OR temporal
 - edm:isShownAt OR edm:isShownBy

AND

- 25% relevant elements have language attributes
- At least one discovery scenario is supported



Europeana as a search engine

Metadata quality at tier 1 - what you can do

- Give meaningful titles, e.g. "Photograph of The Sphinx" not "Photograph"
- Provide meaningful descriptions
- Label the language of all text elements
- Use controlled vocabularies
- Normalise organisation names, peoples' names
- Support discovery by subject, place, date/period and/or agent



Sarmizegetusa (VI)

Parchmark of unexcavated building NW of Forum. View from NW. Roman colony of Ulpia Traiana Augusta Dacica Sarmizegetusa, capital of the province of Dacia

> This record provides a title, short description, simple type and subject indexing, place name and map coordinates. It fulfils Tier 1 but there is room for improvement

SHARE DOWNLOAD CAN I USE IT? Yes @ (1) (S) (E)

View more at The Discovery Programme 🖻

Classifications

Type: Image Subject: aerial photography

https://www.europeana.eu/portal/en/record/2020741/PREHISTORIC_ROMAN_TRANSYLVANIA_0124.html

Metadata Tier 2

Metadata designed to help people to browse and explore even when they're not exactly sure what they are looking for

All requirements for Tier 1 +

- 50% relevant elements have language attributes
- Two discovery scenario's are supported
- One EDM contextual class is completed or a link to a LOD vocabulary is provided



Europeana as an exploration platform

Metadata quality at tier 2 - what you can do

- Improve the quality of your metadata by adding
 - Better subject indexing
 - More spatial information (place names with coordinates)
 - Timespans
 - The names of archaeologists or other actors connected with the site
- Add links to LOD vocabularies (AAT, Geonames, VIAF, etc.)
- Implement at least one EDM contextual class (skos:concept, edm:Place, edm:Timespan or edm:Agent)

Ogham Stone, Gearha South, Co. Kerry, Ireland. (3D Model)



Gearha South Stone, Ogham Stone. Co. kerry by The Discovery Programme



An ogham-inscribed slab of shaly sandstone was discovered free-standing in the .3m x .12m in maximum width and thickness. Its lower end is roughly tapered wi inscribed face and side are ground smooth and the angle features well-spaced, r the dexter angle: BRANADDOVMA MAQI QOLI MUCOI DOVIV ... The last characte



This record has improved its retrievability by adding links to AAT subject concepts and by providing place names with coordinates

SUBJECTS, RESOURCE TYPES, GENRES AND FORMS (CONCEPTS)

Concept Term

http://vocab.getty.edu/aat/300263074

Concept Label

"歐甘文字"] (zh-hant); ["ou kan wen tzu"] (zh-latn-wadegile); ["ogham"] (en); ["õu gān wén zl"] (zh-latn-pinyin-x-hanyu); ["ou gan wen zi"] (zh-latn-pinyin-x-notone); ["ogam"] (nl);

Broader Concept

http://vocab.getty.edu/aat/300200824

Concept Term

http://vocab.getty.edu/aat/300004779

Concept Label

["souterrains (passages)"] (en); ["sótanos"] (es); ["souterrains (passages)"] (nl);

Broader Concept

http://vocab.getty.edu/aat/300004283

PLACE NAMES (PLACES)

Place Term

KE092-049001-/SP.1

Place Label

["Gearha South", "Kerry", "Ireland"] (def);

Latitude

51.8878

Longitude

-9.76109

https://www.europeana.eu/portal/en/record/2020741/OGHAM_CORCU_0001.html

Metadata Tier 3

Metadata designed to help people to browse and explore in a more precise way

All requirements for Tier 1 +

- 75% relevant elements have language attributes
- Two discovery scenarios are supported
- Two EDM contextual classes are completed or a link to a LOD vocabulary is provided



Europeana as a knowledge platform

Metadata quality at tier 3 - what you can do

- Make sure that the language of all text elements is labelled (including organisation names, people's names, provider names)
- Make good use of LOD vocabularies (AAT, Geonames, VIAF, etc.)
- Implement at least two EDM contextual classes
 - skos:concept, edm:Place, edm:Timespan or edm:Agent

Summary: Tiers 2-4

Content

- A direct link to image and text objects (800-1200+ pixels for images) is provided
- A link to an embeddable viewer for audio, moving image and 3D objects (or a link to content on a web-page) is provided
- Content has a Europeana rights that permits re-use (tiers 3 and 4)

Metadata

- Meaningful title and description
- Language of metadata is labelled
- Browse by subject, places, date/ timespan, and/or agents are supported where relevant
- edm:contextual classes (skos:Concept, edm:Place, edm:Timespan and/or edm:Agent) are used where relevant

Acknowledgements

These training materials were developed in collaboration with the Europeana Archaeology project and with funding by the European Commission under the *Connecting Europe Facility (CEF) Telecom Programme*

